





# 3 Bedroom Semi-detached House For Sale

177, Parsonage Lane, Enfield, Greater London, EN1 3UJ

**Property Status: On The Market** 

Report Generated on 25 / 08 / 2023



### 3 Bedroom Semi-detached House For Sale

177, Parsonage Lane, Enfield, Greater London, EN1 3UJ

**Property Status : On The Market** 

Tenure	Freehold	
Sale History	1. 04/01/2008 - <b>£420,000</b> 2. 21/07/2003 - <b>£250,000</b>	
Title Number	MX83823	
Bedrooms	3	
Total Floor Area	1,270.14 Sq.Ft. (118.00 Sq.M.)	
Habitable Rooms (EPC)	5	
Tenure Data From EPC	Owner-occupied	
Flood Risk	Not a Flood Risk Area	
EPC Rating	64 / D	
EPC Ratings in the Area	Domestic EPC in the Area ☑	
Li O nalings in the Area	Non-Domestic EPC in the Area ☑	
Town / City	Enfield	
County	Greater London	
Council	Enfield	
Local Authority	E0900010 (click to know more)  ☐	
Constituency	Enfield North	
Region	London	
Planning Permission Applications	1	



# **Contents**

Property Information	5
Property Images	6
Floor Plan	7
Map & Satellite View	8
EPC	9
Sold Prices on Street	10
Historical Planning data of Property	11
Historical Neighbouring Planning Data	12
Market Information	13
Property Comparables	14
On Market Property Comparables	15
On Market Rental Comparables	16
Primary Schools	17
Secondary Schools	18
Universities	19
Transportation	20
Broadband & Mobile	21
Crime Rates in Area & Population in Area	22
Hospital / GP / Dentist & NHS Response	23
Carbon Footprint	24
Acknowledgements and Contact Page	25



# **Property Information**



### 3 Bedroom Semi-detached House For Sale

177, Parsonage Lane, Enfield, Greater London, EN1 3UJ

MARKET PRICE £420,000

£725,000 £420,000

Last Sold On: 04/01/2008

PROPERTY TYPE BED ROOMS SIZE (Floor Area) HABITABLE ROOMS (EPC)

Semi-detached 3 1,270.14 Sqft 5 (118.00 sq. m.)



# **Property Images**



















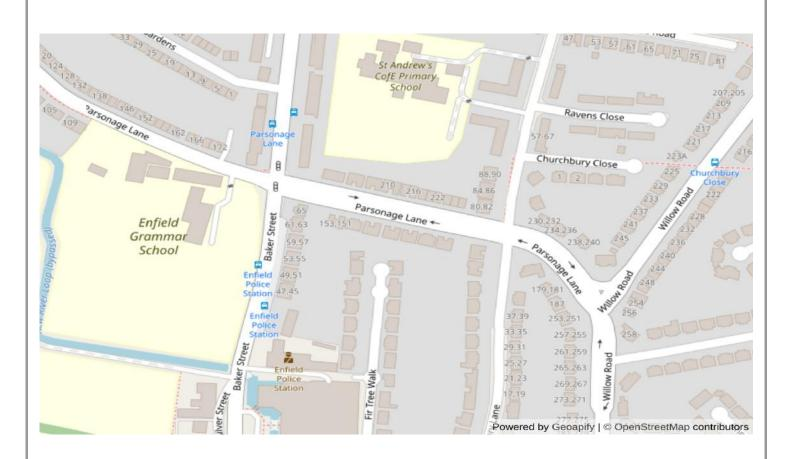
### Floor Plan




This floorplan is for illustrative purposes only and is not drawn to scale. Measurements, floor-areas, openings and orientations are approximate. They should not be relied upon for any purpose and do not form any part of an agreement. No liability is taken for any error or mis-statement. All parties must rely on their own inspections.



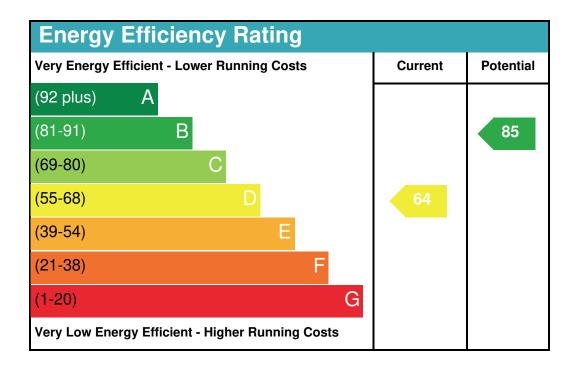
### Map View & Satellite View







### **Energy Performance Certificate**



Current Energy Efficiency

64 / D

Inspection Date

02 / 11 / 2021

Tenure

**Owner-occupied** 

Number Habitable Rooms

5

Potential Energy Efficiency

85 / B

Valid Until

02 / 11 / 2031

Local Authority

E09000010

Total Floor Area

1,270.14 Sqft



### **Sold Prices on Street**

We found 12 properties with sold history near EN1 3UJ.

Semi-detached	Free	hold Terraced	Freehold
167, Parsonage Lane,	Enfield, Greater London, EN1	3UJ 226, Parsonage Lane,	Enfield, Greater London, EN1 3UQ
Sold Price	Sold Date	Sold Price	Sold Date
£645,000	16/11/2022	£625,000	22/09/2020
Semi-detached	Free	hold Semi-detached	Freehold
169, Parsonage Lane,	Enfield, Greater London, EN1	3UJ 157, Parsonage Lane,	Enfield, Greater London, EN1 3UJ
Sold Price	Sold Date	Sold Price	Sold Date
£585,000	07/09/2018	£625,000	13/04/2018
Semi-detached	Free	hold Semi-detached	Freehold
206, Parsonage Lane,	Enfield, Greater London, EN1	3UQ 63, Baker Street, Enfie	eld, Greater London, EN1 3EU
Sold Price	Sold Date	Sold Price	Sold Date
£553,000	23/06/2015	£450,000	22/11/2013
Semi-detached	Free	hold Semi-detached	Freehold
151, Parsonage Lane,	Enfield, Greater London, EN1	3UJ 55, Baker Street, Enfie	eld, Greater London, EN1 3EU
Sold Price	Sold Date	Sold Price	Sold Date
£387,000	30/11/2012	£480,000	12/10/2011
Semi-detached	Free	hold Semi-detached	Freehold
47, Baker Street, Enfie	d, Greater London, EN1 3EU	214, Parsonage Lane,	Enfield, Greater London, EN1 3UQ
Sold Price	Sold Date	Sold Price	Sold Date
£430,000	07/05/2010	£375,000	11/02/2010
Semi-detached	Free	hold Flat	Leasehold
	Enfield, Greater London, EN1		e, Enfield, Greater London, EN1 3UJ
Sold Price	Sold Date	Sold Price	Sold Date
£420,000	04/01/2008	£164,000	27/07/2006



# **Planning Data on Property**

Full Address of Property / Update Submission	Planning Reference number	Planning Description
177, Parsonage Lane, Enfield, EN1 3UJ 11-08-2011	Ref. No. : TP/11/0880 Decision - <b>Granted With Conditions</b>	Single storey rear extension.



# **Neighbouring Planning History**

Full Address of Property / Update Submission	Planning Reference number	Planning Description
173a Parsonage Lane Enfield EN1 3UJ 30-06-2023	Ref. No. : 23/01623/FUL Decision - <b>Granted With Conditions</b>	Single storey rear extension.
47 Churchbury Lane Enfield EN1 3UN 04-11-2022	Ref. No. : 22/03201/CND Decision - <b>Granted</b>	Details pursuant to ref: 19/02688/FUL: Cycle Parking (4), Waste Materials (5), Water Conservation (6), Landscaping Plan (7) for Conversion of single-family d
63 Baker Street Enfield EN1 3EU 10-11-2021	Ref. No. : 21/03526/HOU Decision - <b>Granted With Conditions</b>	Single storey rear extension.
151 Parsonage Lane Enfield EN1 3UJ 28-07-2020	Ref. No. : 20/01764/CEA Decision - <b>Granted</b>	Single storey rear extension together with extension to roof at side to provide gable end with rear dormer and rooflights.
55 Baker Street Enfield EN1 3EU 06-05-2020	Ref. No. : 20/00686/CEA Decision - <b>Granted</b>	Ancillary use of property by the residential occupier for business purposes in connection with chauffeur driven car hire.
224 Parsonage Lane Enfield EN1 3UQ 20-04-2018	Ref. No. : 18/00529/HOU Decision - <b>Granted With Conditions</b>	Single storey rear extension.
224 Parsonage Lane Enfield EN1 3UQ 05-02-2018	Ref. No. : 17/05142/CEA Decision - <b>Refused</b>	Single storey rear extension.
224 Parsonage Lane Enfield EN1 3UQ 08-11-2017	Ref. No. : 17/03788/PRH Decision - No Objection PA Not Required	Single storey rear extension 3.5m deep x 3.4m high (2.75m high to eaves).
224 Parsonage Lane Enfield EN1 3UQ 30-10-2017	Ref. No. : 17/03782/CEA Decision - <b>Granted</b>	Rear and side dormer with front rooflight
206 Parsonage Lane Enfield EN1 3UQ 28-09-2017	Ref. No. : 17/03489/HOU Decision - <b>Granted With Conditions</b>	Single storey rear extension.
155 Parsonage Lane Enfield EN1 3UJ 11-04-2017	Ref. No. : 17/00659/CEA Decision - <b>Granted</b>	Single storey rear extension submitted pursuant to prior approval ref: 16/03945/PRH.
206 Parsonage Lane Enfield EN1 3UQ 28-10-2016	Ref. No. : 16/04187/PRH Decision - Objection PA Required Permission Refused	Single storey rear extension 3.590m deep x 3.900m high (2.6m high to eaves).



# **Market Analysis**

Annual Percentage in the Enfield EN1 area has changed by -0.8% in the last 12 months for Semi-detached properties.

To compare the above data, average values across the UK went up by +2.2% in the last 12 months.

The current average price in the **Enfield** area is £696,311.

Property Type	Region / Location	Time Period
Semi-detached	Enfield	Last 12 Months

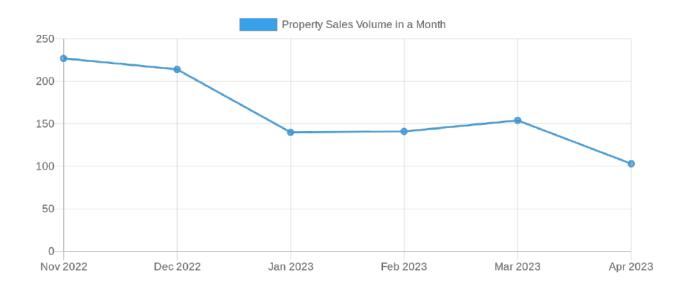








Sale Month	Property Sales Volume	Average Price
Apr 2023	103	£697,493
Mar 2023	154	£696,583
Feb 2023	141	£700,384
Jan 2023	140	£710,328
Dec 2022	214	£722,750
Nov 2022	227	£725,182





# **Property Comparables**

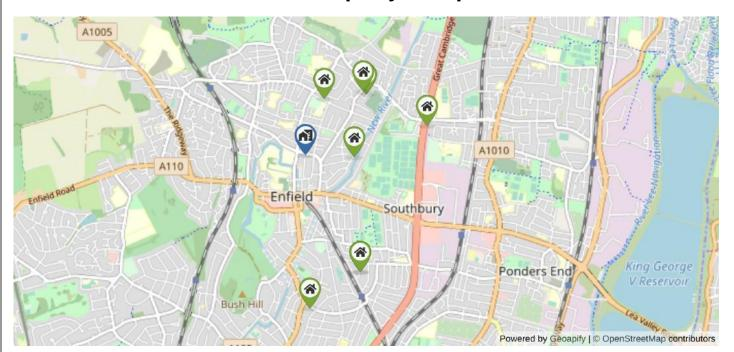
We found 10 sold price comparables recorded in the last 12 months within 1 mile radius near EN1 3UJ for semi-detached properties.



Property Address	Туре	Sold Date	Sold Price	Tenure	Bed	Sqft	£/Sqft	With in miles
13, Queens Road, Enfield, Greater London, EN1 1NE	Semi-Detached	25/05/2023	£750,000	Freehold	-	1378	£544	0.45 miles
72, Graeme Road, Enfield, Greater London, EN1 3UT	Semi-Detached	23/02/2023	£665,650	Freehold	4	1335	£499	0.23 miles
47, Chalkwell Park Avenue, Enfield, Greater London, EN1 2AN	Semi-Detached	13/01/2023	£770,000	Freehold	3	1152	£668	0.46 miles
16, Chapel Street, Enfield, Greater London, EN2 6QE	Semi-Detached	09/01/2023	£875,000	Freehold	3	1399	£625	0.52 miles
64, Churchbury Lane, Enfield, Greater London, EN1 3TY	Semi-Detached	08/12/2022	£560,000	Freehold	3	1195	£469	0.11 miles
167, Parsonage Lane, Enfield, Greater London, EN1 3UJ	Semi-Detached	16/11/2022	£645,000	Freehold	4	1184	£545	0.01 miles
25, Churchbury Lane, Enfield, Greater London, EN1 3TX	Semi-Detached	28/10/2022	£555,000	Leasehold	3	1055	£526	0.12 miles
92, Carnarvon Avenue, Enfield, Greater London, EN1 3DS	Semi-Detached	21/10/2022	£655,000	Freehold	3	1270	£516	0.55 miles
95, Willow Road, Enfield, Greater London, EN1 3BP	Semi-Detached	14/10/2022	£660,000	Freehold	3	1066	£619	0.5 miles
31, Chase Side Place, Enfield, Greater London, EN2 6QA	Semi-Detached	13/10/2022	£685,000	Freehold	3	1227	£558	0.6 miles



# **On Market Property Comparables**



#### Carnarvon Avenue, Enfield, EN1 3DS



Agent: Barnfields - Enfield £600,000 Listing Price: Listing Date: 10-03-2023 Beds: 3 Miles: 0.35



Agent: Hamptons - Enfield Sales £525,000 Listing Price: Listing Date: 14-02-2023 Miles: 0.61 Beds: 3

#### 804, Great Cambridge Road, Enfield, Greater London, EN1 3PW

Orchard Crescent, Enfield, EN1 3NS



Agent: Grange Homes Estate Agents £525,000 Listing Price:

Listing Date: 22-07-2022 Beds: 3 Miles: 0.89

#### Second Avenue, London, EN1 1BT



Agent: Grange Homes Estate Agents

Listing Price:	£750,000
Listing Date:	25-04-2023
Beds: 3	Miles: 0.92

# 50, Tenniswood Road, Enfield, Greater London,



Agent: Chamberlains £500,000 Listing Price: Listing Date: 18-01-2023 Beds: 3 Miles: 0.43

#### 16, Willow Road, Enfield, Greater London, EN1 3NE



Agent: James Hayward £599,995 Listing Price: Listing Date: 25-05-2023 Miles: 0.62 Beds: 3

#### Second Avenue, Enfield, EN1 1BT



**Agents** £750,000 Listing Price: Listing Date: 25-04-2023 Beds: 3 Miles: 0.92

#### 100, Park Avenue, Enfield, Greater London, EN1 2HN

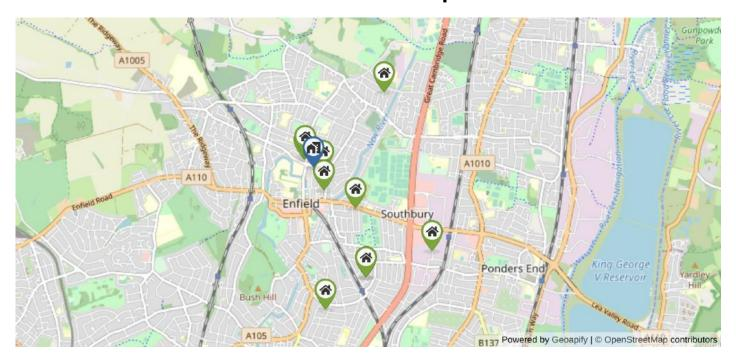


Agent: Unique Estates Property Services

£750,000 Listing Price: Listing Date: 11-07-2023 Beds: 3 Miles: 1.1



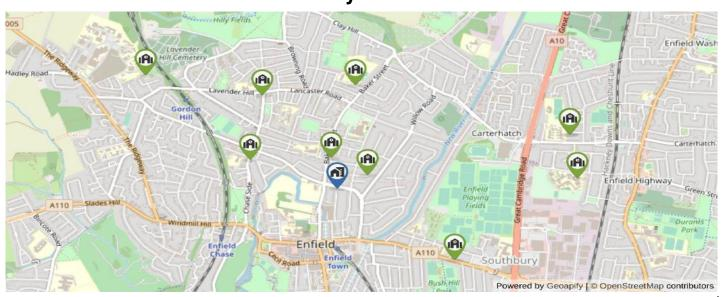
# **On Market Rental Comparables**



Property Address	Agent	Туре	Rent	List Date	Bed	Miles
Parsonage Lane, Enfield, Middlesex, EN1 3UH	Equity Estate Agents, Enfield - Lettings	Semi-detached	£2500	09/08/2023	3	0.09
82, Baker Street, Enfield, Greater London, EN1 3EY	Ellis & Co, Enfield	Semi-detached	£1600	15/07/2023	3	0.1
Baker Street, Enfield, EN1 3EZ	OpenRent, London	Semi-detached	£2300	13/06/2023	3	0.11
301, Willow Road, Enfield, Greater London, EN1 3BX	Accommodation.co.uk, covering National	Semi-detached	£2850	22/08/2023	3	0.21
Southbury Road, Enfield, Middlesex, EN1 1PN	Ellis & Co, Enfield	Semi-detached	£1200	15/07/2023	3	0.48
12, Garnault Road, Enfield, Greater London, EN1 4TR	Arthur Samuel Estate Agents, Walton on Thames	Semi-detached	£2000	08/08/2023	3	0.85
Third Avenue, Bush Hill Park, EN1 1BU	Andrew Stevens, Enfield	Semi-detached	£2200	19/06/2023	3	1
Third Avenue, Enfield, EN1 1BU	Techbeard Ltd	Semi-detached	£2500	01/06/2023	3	1
117, Edenbridge Road, Enfield, Greater London, EN1 2HU	Winkworth, Palmers Green	Semi-detached	£2500	09/08/2023	3	1.17
53, Lincoln Way, Enfield, Greater London, EN1 1TD	haart, Enfield - Lettings	Semi-detached	£2200	02/06/2023	3	1.19



# **Primary Schools**



Schools Map Legend :				F	Primary S	chools	-
OFSTED RATING	NOT SPECIFIED	OUTSTANDING	GOOD		REQUIR	ES IMPROVEME	NT
School Details		Ofsted Rating	Pupils	Distance	Gender	Has Nursery	Private
St Andrew's CofE Primary School 116 Churchbury Lane, Enfield, Middlesex, E	:N1 3UL	0	435	0.15 Miles	Mixed	0	0
St George's Catholic Primary Scho Gordon Road, Enfield, EN2 0QA	ol	0	598	0.17 Miles	Mixed	0	0
Chase Side Primary School Trinity Street, Enfield, EN2 6NS		0	410	0.42 Miles	Mixed	0	0
Lavender Primary School Lavender Road, Enfield, EN2 0SX		<u> </u>	485	0.56 Miles	Mixed	0	0
St Michael's CofE Primary School Brigadier Hill, Enfield, EN2 0NB		$\bigcirc$	432	0.6 Miles	Mixed	0	0
George Spicer Primary School Southbury Road, Enfield, Middlesex, EN1 1	YF	0	827	0.65 Miles	Mixed	0	0
One Degree Academy 1 Chace Village Road, Enfield, EN2 8GH			212	1.06 Miles	Mixed	0	0
Suffolks Primary School Brick Lane, Enfield, EN1 3PU		<u> </u>	262	1.08 Miles	Mixed	0	0
Carterhatch Infant School Carterhatch Lane, Enfield, Middlesex, EN1	4JY	0	323	1.09 Miles	Mixed	0	0
Carterhatch Junior School Carterhatch Lane, Enfield, Middlesex, EN1	4JY	<u> </u>	336	1.09 Miles	Mixed	0	0



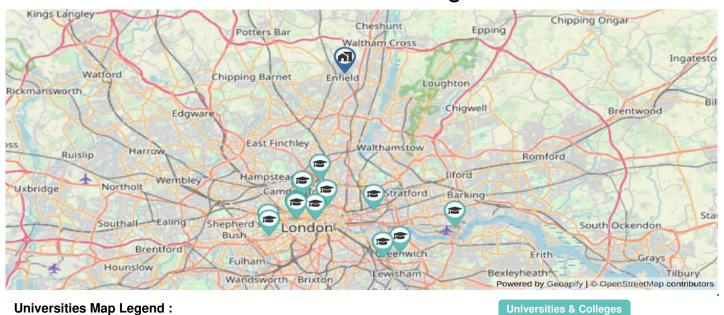
### **Secondary Schools**



#### Schools Map Legend: **Secondary Schools OFSTED RATING** OUTSTANDING **NOT SPECIFIED** GOOD **REQUIRES IMPROVEMENT** Ofsted Rating Pupils Distance **School Details** Gender Has Nursery Private **Enfield County School for Girls** 1096 0.23 Miles Girls Holly Walk, Enfield, EN2 6QG **Enfield Grammar School** 1076 0.29 Miles Boys Market Place, Enfield, EN2 6LN **Chace Community School** 1133 0.31 Miles Mixed Churchbury Lane, Enfield, EN1 3HQ Kingsmead School 1527 0.91 Miles Mixed 196 Southbury Road, Enfield, EN1 1YQ **Bishop Stopford's School** 736 1.11 Miles Mixed Brick Lane, Enfield, Middlesex, EN1 3PU **Highlands School** 1.32 Miles 1561 Mixed 148 Worlds End Lane, London, N21 1QQ **Heron Hall Academy** 1048 1.47 Miles Mixed Queensway, Enfield, Middlesex, EN3 4SA St Ignatius College 1069 1.53 Miles Boys Turkey Street, Enfield, EN1 4NP **Edmonton County School** 1851 1.66 Miles Mixed Little Bury Street, Edmonton, London, N9 9JZ **Capel Manor College** 1.88 Miles Mixed Bullsmoor Lane, Enfield, EN1 4RQ



# **Universities & Colleges**



Universities Man Laurand	Powered by Geoapify   © OpenStreetMap contributors
Universities Map Legend :	Universities & Colleges
London Metropolitan University 🗙 🗙 🗙	
166-220 Holloway Rd, London N7 8DB, United Kingdom	7.3 Mile
The Royal Veterinary College ★ ★ ★	
4 Royal College St, London NW1 0TU, United Kingdom	8.6 Mile
City, University of London 🛨 🚖 🚖	
Northampton Square, London EC1V 0HB, United Kingdom	8.93 Mile
Queen Mary University of London 🛨 🚖 🚖	
327 Mile End Rd, Bethnal Green, London E1 4NS, United Kingdom	9.29 Mile
The London School of Economics and Political Science 🛨 🛨 🛨	
Houghton St, London WC2A 2AE, United Kingdom	9.94 Mile
University of Westminster 🛨 🖈 🗙	
309 Regent St., London W1B 2HW, United Kingdom	10.02 Mile
The London College of Fashion ★ ★ ★	
London College of Fashion, 20 John Prince's St, London W1G 0BJ, United Kingdom	10.09 Mile
The Royal College of Art ★ ★ ★	
Kensington Gore, South Kensington, London SW7 2EU, United Kingdom	11.3 Mile
The Royal College of Music 🗙 🗙 🗙	
Prince Consort Rd, South Kensington, London SW7 2BS, United Kingdom	11.64 Mile
University of East London 🛨 🖈 🖈	
University Way, London E16 2RD, United Kingdom	11.98 Mile
Greenwich University 🚖	
Bounty House, Stowage, London SE8 3DE, United Kingdom	12.37 Mile
Trinity Laban Conservatoire of Music and Dance	
Trinity Laban Conservatoire Of Music & Dance, London SE14 6NH, United Kingdom	12.53 Mile



# **Transportation**



**Transportation Map Legend:** 

Airports

Railway Stations

UG Stations

**Bus Stations** 

#### **Airports**

Allports	
Stapleford Aerodrome, Stapleford Aerodrome, Abridge, Romford RM4 1SJ, United Kingdom	10.04 Miles
Panshanger Aerodrome, Aerodrome in Welwyn Garden City, England	10.66 Miles
London City Airport, Hartmann Rd, London E16 2PX, United Kingdom	11.82 Miles
Luton Airport, Airport Way, Luton LU2 9LY, United Kingdom	19.97 Miles
London Stansted Airport, London Stansted Airport, Diamond Hangar Long Border Road London, Stansted CM24 1RE, United Kingdom	20.27 Miles
London Biggin Hill Airport, Main Rd, Biggin Hill, Westerham TN16 3BH, United Kingdom	22.89 Miles
Fairoaks Airport, Fairoaks Airport, Chobham, Woking GU24 8HU, United Kingdom	29.6 Miles

#### **Railway Station**

l	
Enfield Town, Southbury Rd, Enfield EN1 1YX, United Kingdom	0.29 Miles
Enfield Chase, Enfield, United Kingdom	0.56 Miles
Gordon Hill, Enfield EN2 8RU, United Kingdom	0.82 Miles
Bush Hill Park, Enfield, United Kingdom	1.1 Miles

#### **Underground Station**

Oakwood, London N14 4UT, United Kingdom	2.36 Miles
Southgate, London, United Kingdom	2.68 Miles
Cockfosters, Barnet EN4 0DZ, United Kingdom	3.04 Miles
Arnos Grove, Bowes Rd, Arnos Grove, London N11 1AN, United Kingdom	3.63 Miles

#### **Bus Station**

Enfield Police Station (Stop L), United Kingdom	0.07 Miles
Enfield Police Station (Stop K), United Kingdom	0.1 Miles
Enfield Civic Centre (Stop G), United Kingdom	0.17 Miles
Enfield Civic Centre (Stop H), United Kingdom	0.25 Miles



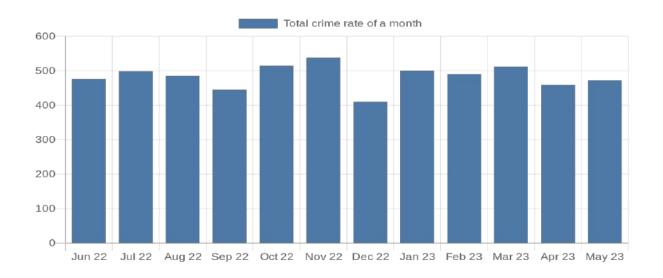
# **Broadband & Mobile**

Speed Type	<b>≛</b> Download Speed	1 Upload Speed
Basic	15 Mbps	1 Mbps
Superfast	51 Mbps	8 Mbps
Ultrafast	1000 Mbps	50 Mbps
	Basic Superfast	Basic 15 Mbps Superfast 51 Mbps

	Provider		Outdoor Speed
Mobile Coverage  Based on voice calls made	E	Very Good Coverage	Very Good Coverage
	Vodafone	Very Good Coverage	Very Good Coverage
	<b>3</b>	Very Good Coverage	Very Good Coverage
	O <sub>2</sub>	Very Good Coverage	Very Good Coverage



#### **Crime Rate**



Crime Rate by Catego	ory		
Anti Social Behaviour	1300	Public Order	303
Bicycle Theft	33	Robbery	147
Burglary	314	Shoplifting	297
Criminal Damage Arson	358	Theft From The Person	202
Drugs	116	Vehicle Crime	785
Other Theft	546	Violent Crime	1326
Possession Of Weapons	28	Other Crime	45

# **Population**

### **EN1 - Population** (2011 - Aug 2022)

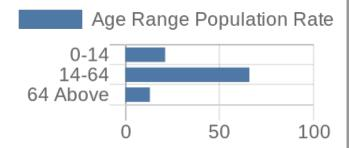
The latest 2021 census report will be published on 2022 march mid

Occupied Households 44,641

Aged	Aged	Aged
0 - 14	14 - 64	64 Above
9,501 (21.11%)	29,665 (65.93%)	5,831 (12.96%)

Males Females 21,637 (48.09%) 23,360 (51.91%)

EN1: Total Population - 44,997





# Hospitals / GP / Dentists / NHS

### **Hospitals**

•	
St Michael	
Gater Drive Enfield EN2 0JB	0.47 Miles
The Cavell Hospital	
Cavell Drive Uplands Park Road Enfield EN2 7PR	0.99 Miles
Chase Farm Hospital	
127 The Ridgeway Enfield EN2 8JL	1.3 Miles
The Kings Oak Private Hospital	
Chase Farm North Side The Ridgeway Enfield EN2 8SD	1.4 Miles
The Kings Oak Hospital	
The Ridgeway Enfield EN2 8SD	1.4 Miles

#### **GP**

The Ridgeway Enfield EN2 8SD

<b></b> -	
Medicus Health Partners - Willow House	0.17
285 Willow Road Enfield EN1 3AZ	Miles
Abernethy House Surgery	0.17
70 Silver Street Enfield EN1 3EB	Miles
Medicus Health Partners - Southbury Road	0.35
73 Southbury Road Enfield EN1 1PJ	Miles
White Lodge Medical Practice	
White Lodge Medical Practice 105-109 Chase Side Enfield EN2 6NL	0.4 Miles

#### **Dentists**

0.22
Miles
0.32
Miles
0.57
0.57 Miles

### **Response Times of NHS Services**

Category	Approx. Respons Time (Min:Sec)
C1	07 mins 09 secs
C1T	11 mins 55 secs
C2	52 mins 29 secs
C3	07 mins 23 secs
C4	50 mins 28 secs

- C1: Calls from people with life-threatening illnesses or injuries such as cardiac arrest or serious allergic reaction (fastest response)
- C1T: Calls from people with life-threatening illnesses or injuries such as cardiac arrest or serious allergic reaction where the patient was transported (fastest response)
- C2: Emergency calls for conditions and injuries such as burns, epilepsy and strokes (high priority)
- C3: Urgent calls for conditions and injuries such as late stages of labour, non-severe burns, and diabetes. Transportation to A&E may not be required
- C4: Less urgent calls for conditions such as diarrhoea and vomiting and urine infections and flu. Advice via phone / GP referral may be recommended over the phone



# **Carbon Footprint**

# Current Carbon Intensity **201**

gCO2/kWh



(Lower is Better)



Fuel Type	Percentage (%)
Gas	47.9
Nuclear	30.6
Solar	11.6
Wind	6.2
Imports	2.4
Biomass	1.3
Coal	0
Other	0
Hydro	0
Tiyulo	0

The Carbon Intensity forecast includes CO2 emissions related to electric power generation. This includes emissions from all large metered power stations, interconnector imports, transmission and distribution losses. It also accounts for renewable national electricity demand for embedded wind and solar generation.



LetsBid Property is the home of estate agency solutions. Our platform offers a comprehensive range of services to help you buy, sell, rent, or manage your property. With our advanced technology and expert team, we make the process of buying or selling property easier and more efficient than ever before. Whether you are a first-time buyer or an experienced investor, we have the tools and expertise to help you achieve your property goals. So why wait? Join LetsBid Property today and start your property journey with us!

### **Lets Bid Property**

5 Goodge Place, London, W1T 4SD

Tel: 02083508575

Email: info@letsbidproperty.co.uk

Disclaimer: The information contained within this report is for general information purposes only and to act as a guide.

Lets Bid Property aggregate this data from a wide variety of sources and while we endeavour to keep the information up to date and correct, we make no representations or warranties of any kind, express or implied, about the completeness, accuracy, reliability, of the information or related graphics contained within this report for any purpose. Any reliance you place on such information is therefore strictly at your own risk. In no event will we be liable for any loss or damage including without limitation, indirect or consequential loss or damage, or any loss or damage whatsoever arising from loss of data or profits arising out of, or in connection with, the use of this report.